## **City of Woodburn**



Community Development Department

Building Division

270 Montgomery Street

503-982-5250

building@ci.woodburn.or.us

## Instructions for preparing a **RESIDENTIAL SITE PLAN**

Site plan must be current, drawn to scale on minimum 8 1/2 x 11 paper, and show all property lines and easements.

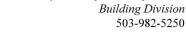
## ITEMS TO INCLUDE ON YOUR SITE PLAN:

- ♦ North Arrow
- ♦ Scale of drawing
- Street name accessing the property
- Property lines and dimensions (existing & proposed)
- Onsite driveways, walkways, private roads (existing & proposed)
- Structures (existing & proposed) include dimensions and distance to all property lines and other structures
- ♦ Utility lines and easements
- Fences, retaining walls (existing & proposed)

- Natural features including ground slope and direction of slope, streams, ponds, other drainage ways, trees
- Wells (existing & proposed) on this property and adjacent properties within 100 feet
- Septic System & Replacement Area show existing septic tank, drain field lines and distance from structures and property lines
- ♦ Cuts/Fills adding and/or removing dirt
- ♦ Elevations at lot corners or construction area and at corners of building site
- Total lot area & total lot coverage amount of roofed area (existing and proposed)

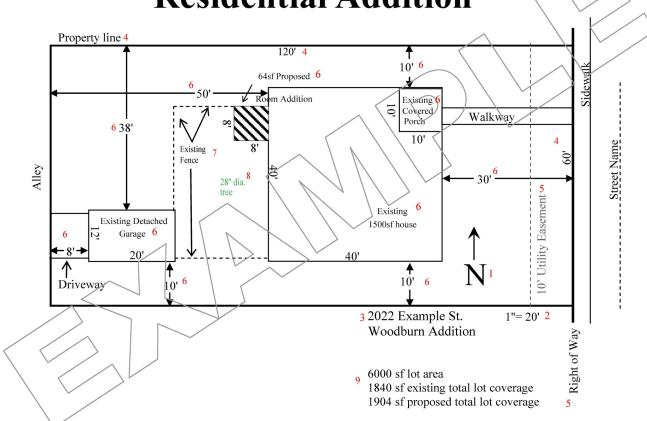
Failure to include all of the required items listed may delay the review process and the issuance of a permit.

Additional information such as patio slabs, walkways, roof overhangs, trees, etc., may be required.





**Example Site Plan for a Residential Addition** 



## **Basic Elements of a Site Plan**


- 1. North Arrow
- 2. Scale
- 3. Address of the property
- 4. Property boundaries with dimensions
- 5. Locations of any easements, right of ways, & setbacks
- 6. Outline of all improvements and structures (existing & proposed) with dimensions and the distances to nearest boundaries.
- 7. Fences, retaining walls (existing & proposed)
- 8. Natural features including trees
- 9. Lot area and coverage



Project Name

**Project Address** 

HOA Approval? ☐YES ☐ NO ☐ N/A



SITE PLAN

2' 10'

Lot Area

**Existing Lot Coverage** 

Proposed Lot Coverage



NORTH